New Developments in Federal Wetlands Permitting

28th Annual Environmental Permitting Summer School

Marco Island, July 22 – 25, 2014







US Army Corps of Engineers BUILDING STRONG_®



Panelists

Todd Sumner Law Office of Todd Sumner

Tunis McElwain USACE, Ft. Myers Section Chief

Sarah Laroque EarthBalance® Ed Murawski Kleinfelder

Mike Drauer Stantec

Tom Roberts E Sciences





Agenda

Regulatory Program Goals

Delineation

- Regional Supplement
- Pre-application Meeting

Application Review Process

- Agency Coordination
- Avoidance and Minimization
- Mitigation Rule
- Public Interest Review Criteria
- What is new with the USACE?





Corps Regulatory Program Goals

Maintaining a Balance

- To enhance the efficiency of the Corps administration of its regulatory program.
- To provide strong protection of the Nation's aquatic environment, including wetlands.
- To ensure that the Corps provides the regulated public with fair and reasonable decisions.






Wetland Delineation

The Atlantic and Gulf Coastal Plain Regional Supplement used in the delineation of wetlands has officially changed from an Interim status to a **Finalized status.**

Check that you are using the latest data sheet.

The finalized version of the Atlantic and **Gulf Coastal Plain Regional Supplement** can be found online at: http://www.usace.army.mil/CECW/Documents/cecwo/reg/AGC P_regsupV2.pdf



ERDC/EL TR-10-20





National Wetland Plant List

- The NWPL provides a list of wetland plants by species and their wetland ratings.
- The National Wetland Plant List has been updated and involved regional interagency panels, in cooperation with the national interagency panel.
- A final NWPL was published in the 5/09/2012 Federal Register. (77 FR 27210)
- The 2012 NWPL should be used in any wetlands delineations performed after 6/1/12.





Pre-application Meetings

Advantages of pre-application meetings?

- Obtain your USACE permit application ID number.
- Identify issues that might lead to lengthy RAI's.
- Speeds up the review process explain your project face-to-face.
- Time critical projects strategize how to get through the process within your timeframe.
- Creates an opportunity to minimize overall risk and expenses for a particular project.





Pre-application Meetings

- **Identify Permit Types**
- **General Permits:**
 - Nationwide Permits (NWP) regional conditions Regional General Permits (RGP) Programmatic General Permits (PGP)
- Individual Permits:

 - Standard Permits (SP) Letters of Permission (LP)
- Discuss potential issues (ESA, SHPO, Wetlands issues).
- Discuss avoidance, minimization, and mitigation





Items for a Complete Application

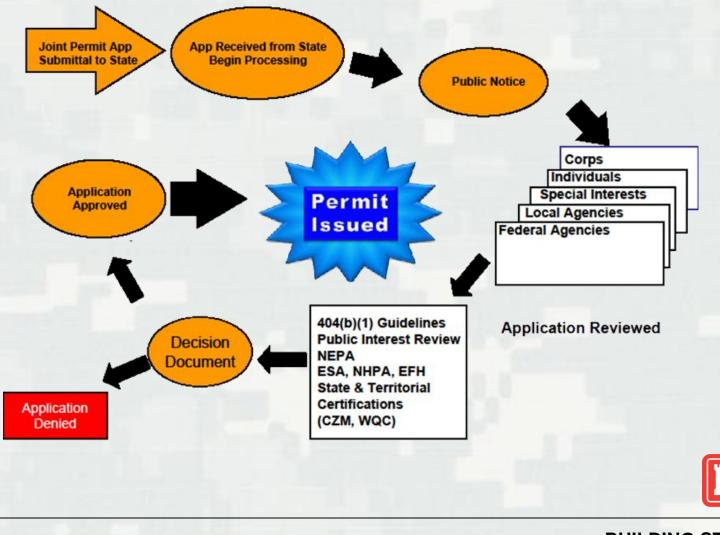
Items to include in submittal package to generate a Public Notice (PN):

- Signed Application (agent letter)
- Project Description
- Adjacent Property Owners Addresses
- Statements on the Avoidance and Minimization of Wetland Impacts
- Statement on Compensatory Mitigation, or why mitigation is not offered
- One set of 8.5" x 11" drawings which include: a vicinity/location map
- Overall site plan, plan with wetland boundaries and proposed wetland impacts, and a cross section





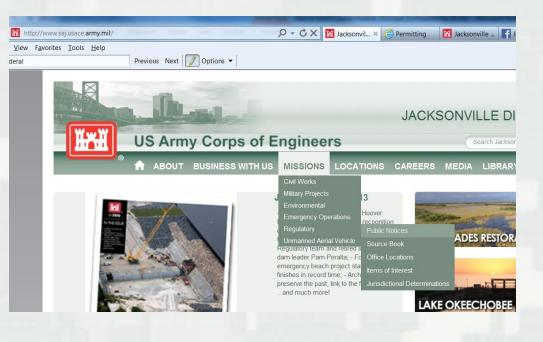
Permit Review Process



U.S.ARM

Public Notice

The Public Notice page allows the public to look up information on projects, so that they can then submit written comments and concerns to the Corps.







Public Notice Mailing Lists

- Florida
- Antilles
- Tropical Storms & Other Emergencies
- Special Issues These are public notices that involve the Regulatory program but which are generally not limited to one particular geographic area.
- Administrative Penalty

saj-rd-webmaster@usace.army.mil





Public Notice

	Ma	JACKSONVILLE DISTRICT	
US AK V	Corps of Engineers	Search Jacksonville District	
® ♠ ABOUT	NNESS WITH US MISSIONS LOCATIONS	CAREERS MEDIA LIBRARY CONTACT	
HOME > MISSIONS > REGULATORY > PUBLIC NOTIC	ES		
Public Notices Archive		1 2 3 4 5 6 7 8 9 10 20	
2013 (95)	SAJ-1986-00479 (SP-MJW) - 7/1/2013: Palm Beach County. City of Boca Raton. Boca Raton, Florida. PROJECT PURPOSE: Basic: The project purpose is shoreline stabilization and storm protection. Overall:		
2012 (1)	The overall project purpose is shoreline stabilization and storm protection along the beaches of North and Central Boca Raton.		
Dublic Medice Medifications	Expiration date: 7/30/2013		
Public Notice Notifications The Jacksonville District currently has	ATTACHMENTS: Graphics		
five categories of public notice			
notification mailing lists. If you wish to receive email notifications when new	<pre>sAJ-2013-00401 (SP-CF) - 6/27/2013: Broward County. Terra World Investments, Inc; c/o David Martin. Miami, Florida. PROJECT PURPOSE: Basic: The basic project purpose is a residential development. Overall: The overall project purpose is to provide a multi family residential development in Southwest</pre>		
public notices are added to this page, please send a request to Regulatory			
Webmaster. Each category is described below. Be sure to specify	Expiration date: 7/18/2013		
which list(s) you want to be included on.	ATTACHMENTS: Graphics		
Florida - This includes all public notices for projects being reviewed for			
Standard Permits within the State of	SAJ-2012-03344 (SP-CGR) - 6/27/2013: Municipality of Juncos and Municipality of Las Piedras, Puerto Rico. Randy Hickok; NRG Solar Juncos LLC. Carslbad, California. PROJECT PURPOSE: Basic: Solar photovoltaic generating facility Overall: To generate and selling approximately 52 MW of renewal energy to Juncos Transmission Center of the Puerto Rico Electric Power Authority. <i>Expiration date: 7/27/2013</i>		
Florida.			
Antilles - This includes all public notices for projects being reviewed for			
Standard Permits within the Antilles	ATTACHMENTS: Graphics		
locs/regulatory/publicnotices/20130701-SAJ-1986-00479-P			



BUILDING STRONG_®

Agency Coordination

Agencies copied on the PN for coordination and comment:

- U.S. Fish and Wildlife Service (USFWS)
- National Marine Fisheries Service (NMFS)
- FL Department of State Division of Historical Resources (SHPO), and in some cases the Seminole and Miccosukee Tribes of Indians
- EPA





USFWS - Listed Species

Several keys are in place to expedite the coordination process



Wood Stork





Indigo Snake

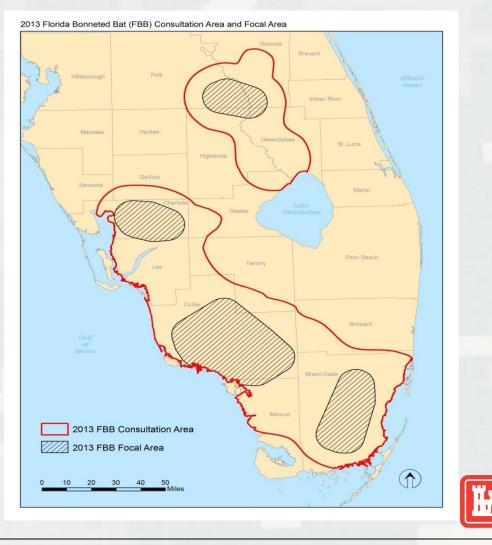


Manatee



Florida Bonneted Bat







NMFS - Listed Species

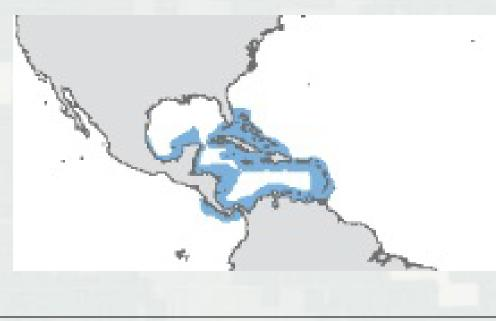
The NMFS requires coordination for listed species such as the Right Whale, Smalltooth Sawfish, swimming Sea turtles, etc.





NMFS – Candidate Listed Coral Species

- Seven Species proposed for Listing
- Acropora spp. proposed for endangered
- Available at NMFS website:
 - http://sero.nmfs.noaa.gov/pr/esa/82%20Coral/Corals_Distribution_ Maps_SE.pdf







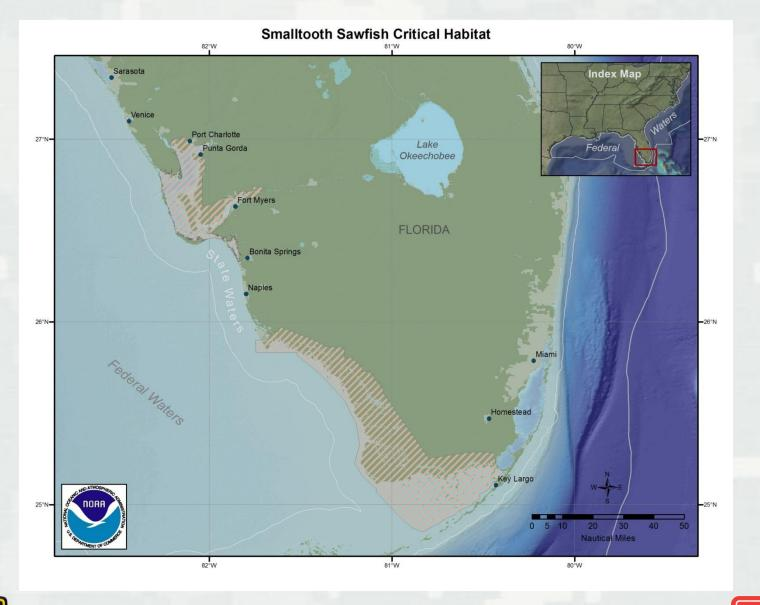


NMFS Listed Species Critical Habitat

- Smalltooth Sawfish
- Johnson's Seagrass
- Acropora spp.
- Gulf Sturgeon
- Right Whale
- NMFS IS DOING BIOLOGICAL OPINIONS FOR PROJECTS AFFECTING CRITICAL HABITAT
- http://sero.nmfs.noaa.gov/pr/GISDataandMaps.htm



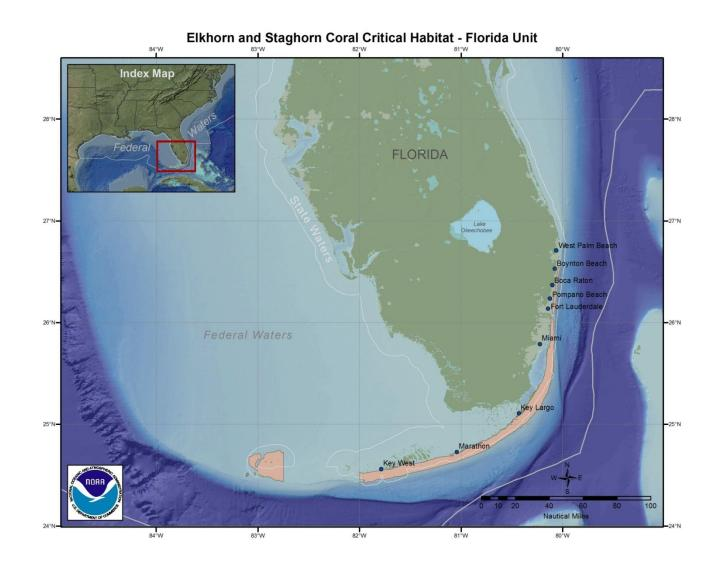






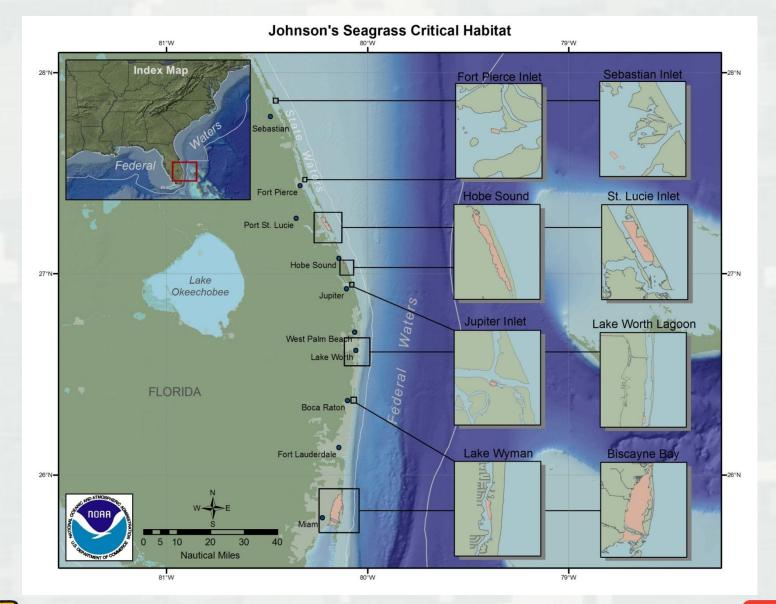
BUILDING STRONG_®

R

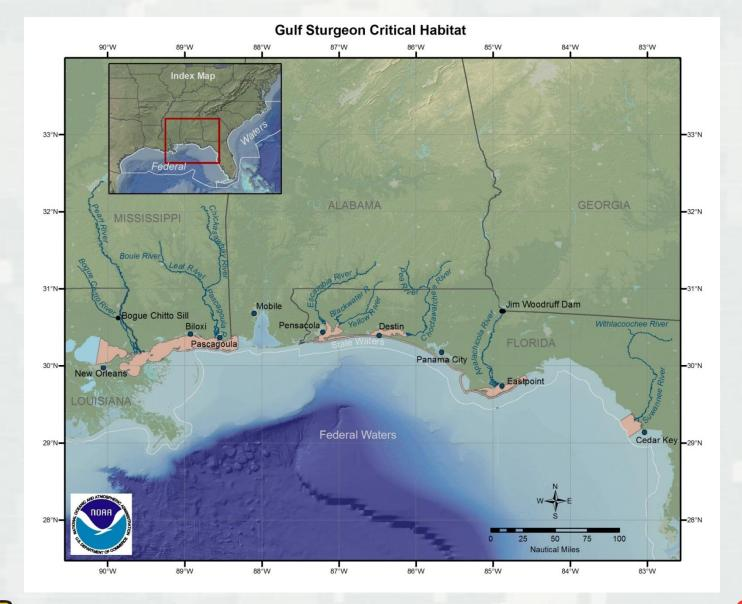




BUILDING STRONG_®



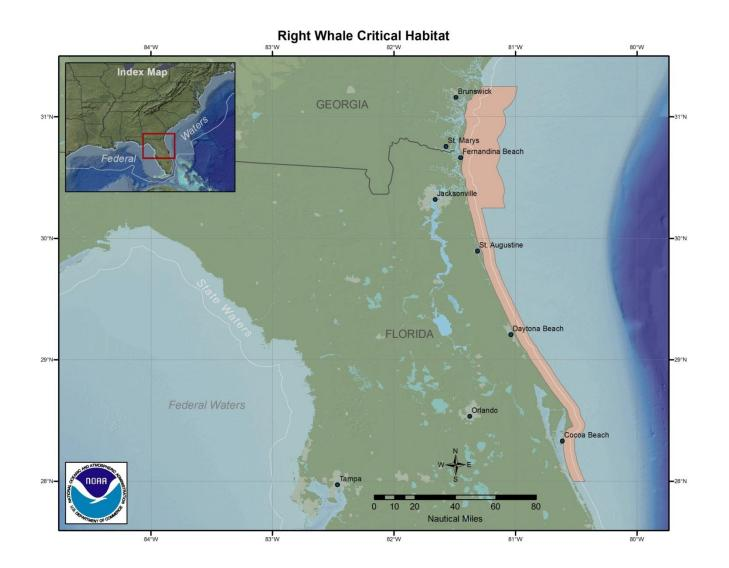








BUILDING STRONG_®





BUILDING STRONG_®

NMFS – Essential Fish Habitat

The NMFS has a separate coordination for Essential Fish Habitat (EFH).









State Historic Properties/ Cultural Resources

- State Coordination:
- Florida Department of State Division of Historical Resources to ensure cultural resources are not adversely affected.
- Seminole and Miccosukee Tribes of Indians.











Avoidance and Minimization 404(b)(1) Guidelines

Project Purpose

- Sequential Process:
 - Avoidance
 - Minimization
 - Compensation Mitigation
- Corps Determines Least Environmentally Damaging Practicable Alternative
- Corps Reviews Mitigation Proposal (No Net Loss of Wetland Functions and Values)





Mitigation Rule

- Promotes consistency and predictability similar standards and criteria for all mitigation projects
- Improve long-term ecological success of mitigation projects
- Mitigation banks throughout FL are based on a watershed approach
- Mitigation Plans must include the 12 Fundamental Elements





All Mitigation Plans (12 fundamental elements)

- 1. Project objectives
- 2. Site selection factors
- 3. <u>Site protection</u> <u>instrument</u>
- 4. Baseline information (at impact site and compensation site)
- 5. Credit determination methodology
- 6. <u>Work plan</u>



- 7. Maintenance plan
- 8. <u>Performance</u> <u>standards</u>
- 9. <u>Monitoring</u> <u>requirements</u>
- 10.<u>Long-term</u> <u>management plan</u>
- 11.Adaptive management plan
- 12. Financial assurances







Order of Preference for Mitigation

Mitigation rule and preferred mitigation type:

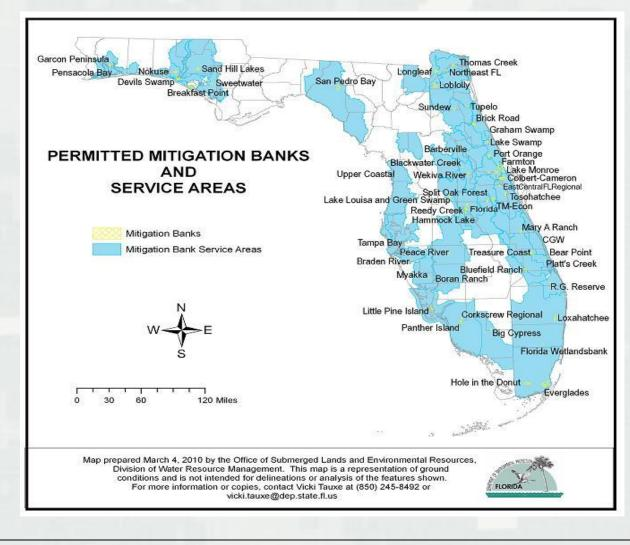
- 1. Mitigation bank credits
- 2. In-lieu fee program credits
- 3. Permittee-responsible mitigation under a watershed approach
- 4. On-site and/or in-kind permittee-responsible mitigation
- 5. Off-site and/or out-of-kind permitteeresponsible mitigation



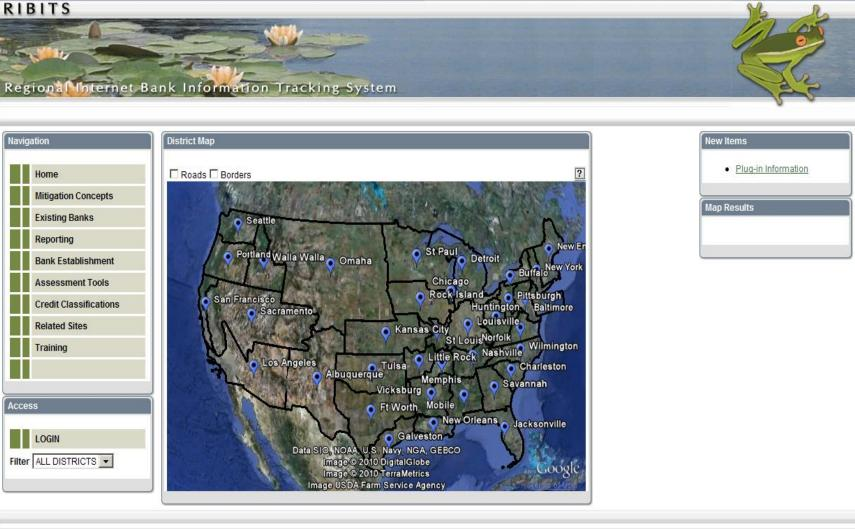




Mitigation Banks







https://rsgis.crrel.usace.army.mil/ribits/f?p=107:2:3253643864609913





BUILDING STRONG_®

What's New with the Corps?

- Proposed Rulemaking Waters of the U.S.
- Interpretive Rule
- Jacksonville District Workforce Reshaping
- Permit Modifications
- Indirect effects tool





Proposed Rulemaking – Waters of the U.S.

- Published in the Federal Register on April 21, 2014
- Joint EPA & Corps proposed rule to define the scope of waters protected under the Clean Water Act (CWA)
- Close of the comment period extended from July 21, 2014 to October 20, 2014.





Comments Rulemaking

- Submit your comments, identified by Docket ID No. EPA–HQ–
- OW-2011-0880 by:
- Federal eRulemaking Portal: http://www.regulations.gov.
- Email: <u>ow-docket@epa.gov</u>.





CLEAN WATER ACT INTERPRETIVE RULE FOR 404(f)(1)(A)

- Effective on April 03, 2014
- Public Notice Can Be Found Here: <u>http://www.saj.usace.army.mil/Missions/Regulatory/PublicNotices.aspx</u>
- <u>Exempted</u> from permitting certain agricultural conservation practices based on the Natural Resources Conservation Service (NRCS) conservation practice standards that are designed and implemented to protect and enhance water quality.





INTERPRETIVE RULE CONTINUED

- This rule is in effect.
- More information can be found here:

http://water.epa.gov/lawsregs/guidance/wetlands/CWAwaters.cfm





Jacksonville District Workforce Reshaping

- Reshape the Workforce to meet the challenges of reduced funding
- Establish an Objective Organization to maintain core competencies for future mission requirements
- Civil Works Budget Reduced
- Reduced Staffing Levels





PERMIT MODIFICATIONS

- Increase in modifications to issued permits
- Modifications range from time extensions to total project redesign
- Compliance with special conditions of existing permit must be determined
- Special conditions must be reviewed for any changes in policy or additional endangered species listed





MODIFICATION CHECKLIST

SAJ Permit Modificatio	n Compliance Checklist & Initial Desk Review		
Current Modification # Date Permit Issued	Date Current Expiration		
Date last ModifiedDate Mod. Request	Date Proposed Expiration		
Date Work Completed			
v s as Self- cert submitted Deviations (self-cert) indicated Deviations indicated w/i authorization Deviations indicated w/i authorization As-builts submitted Deviations indicate compliance w/ terms Bathymetric survey submitted & in compliance Benthic survey submitted & in compliance Deviations check by per aerial photography Compliance check performed per agency report Compliance check performed site visit by Corps Compliance check performed per agency report Compliance check performed site visit by Corps Consent to Easement obtained Other reports indicate compliance Compliance due have been submitted Devisited Compriance check performed certained Devisite of the compliance Consent to Easement obtained Other reports indicate compliance Other reports indicate compliance Other reports indicate compliance Devisited Devisite	V S BA V S BA D Mitigation Bank credits V N BA D D amount purchased correct D D amount purchased correct D D amount purchased correct D D functional assessment correct D D ILF credits purchased from correct project D D Mitigation changes consistent w/ permit decision D Conservation Easement executed, recorded D Conservation Easement language approved by OC D Terms of the Conservation Easement D MOA/PA fully executed & in compliance D MOA/PA treatment completed & in compliance D MOA/PA treatment completed & in compliance		

Date:

From: Permitting Section/PM

To RD-PE:

Please review/locate the following information:

Additional information/explanation:



Version 1.1



MODIFICATION TIPS

- Before requesting a permit modification:
 - Ensure you are the permittee
 - Agents must be authorized to act on behalf of the permittee
 - Read the Special Conditions
 - Check mitigation requirements timing
 - Check timing of any endangered species conditions





Time Extensions

- Are a type of modification
- First request 2 years
- Second request 5 years with Public Notice
- Third request not likely to be approved







MODIFICATIONS

- Require the PM to understand original permit (reviewer may not be the same)
- Time consuming
- No time frames for completion
- Endangered species review may have changed since the permit was issued





INDIRECT EFFECTS TOOL

- Guidance for the Assessment of Indirect and Secondary Effects and Impacts in Wetlands for Compensatory Mitigation
- PN issued June 20, 2014

http://www.saj.usace.army.mil/Missions/Reg ulatory/PublicNotices.aspx





Chain of Command

Jacksonville District: Regulatory Division:

Permits Branch:

Sections: Jacksonville Cocoa Tampa Panama City Pensacola Ft. Myers Miami Palm Beach Gardens Antilles Enforcement Special Projects Col. Dodd Donnie Kinard Tori White Osvaldo Collazo Stephen Sullivan

Kelly Unger Irene Sadowski Kevin O'Kane Andrew Kizlauskas Clif Payne Tunis McElwain Ingrid Sotelo Susan Kaynor Sindulfo Castillo Theresa Hudson Deb Wegmann District Commander Division Chief Deputy Chief North Branch Chief South Branch Chief

Section Chief Section Chief Section Chief Section Chief Section Chief Section Chief Section Chief Section Chief Section Chief Section Chief Branch Chief



